#### 10<sup>th</sup> Annual New Partners for Smart Growth Successful Multi-jurisdictional Planning Partnerships

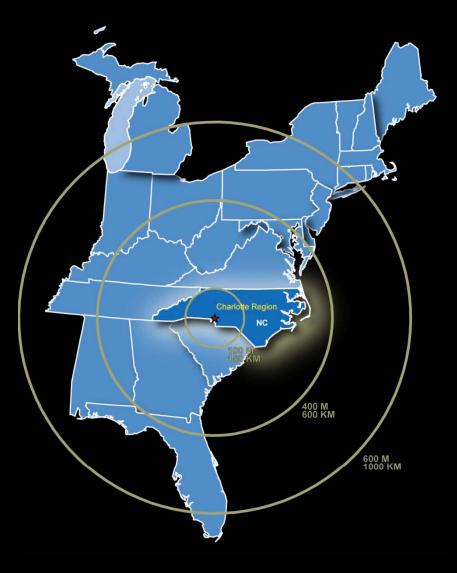
February 3-5, 2011 Charlotte, North Carolina

# **Bill Duston - AICP**



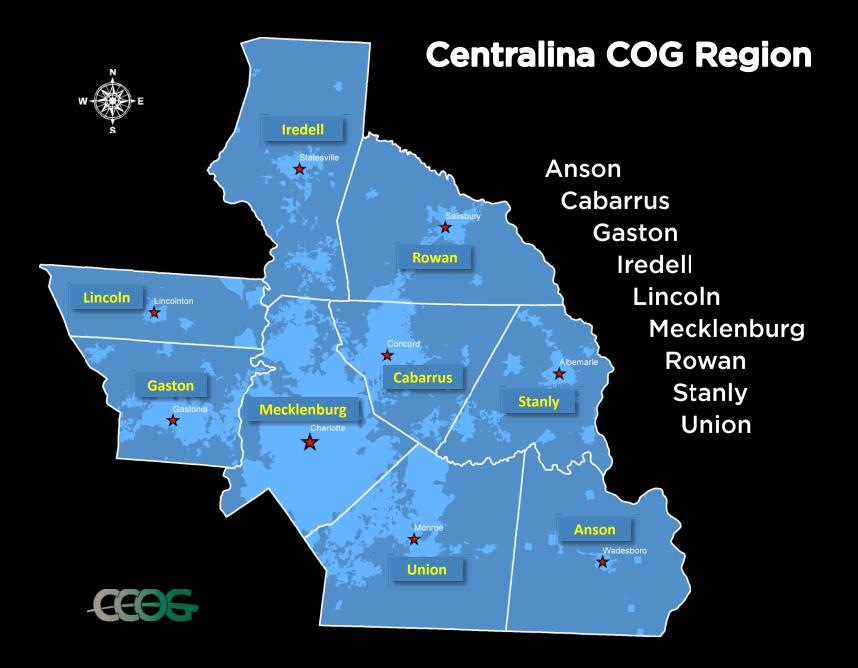
**Centralina Council of Governments** 

#### Charlotte Region - NC









### **Gaston County, NC - Location and Geography**

- Gaston County is located in the south central "Piedmont" section of North Carolina.
- Gaston County is:

midway between the Florida Keys and New England; and,
200 miles from the Atlantic Ocean, making it a strategic center for serving the entire Eastern United States.

- Gaston County has an area of ~365 square miles.
- The County's geography consists primarily of gently rolling hills.
- Average elevation is approximately 825 feet.
- The Catawba River and its South Fork tributary formerly were used for industrial purposes; now, being appreciated for its natural features (parks, greenways, boating, fishing, etc.)



#### **Economic And Demographic Data**



Demographic Projections Show County Population Over 200,000

**Projected population 2015:** 224,723 - the second-largest county in the MSA

Charlotte-Gastonia-Concord MSA Projected population 2013: 2,490,721

**Estimated per capita income 2015**: Gaston \$25,755

#### **Gaston County Key Economic Indicators**

August 2010 Data





### **Centralina Council of Governments**

...the lead organization to coordinate regional solutions for growth and quality of life issues.

Bill Duston, AICP Planning Director 704 348-2709 bduston@centralina.org




## Mrs. Lucy Penegar

#### **Historic Preservation Commission**





Stowe Manor, Belmont N.C.



Lovay Mill, Gastonia N.C.



Parkdale Mills Village, Gastonia N.C.



#### Lucy R. Penegar Gaston County Historic Preservation Commission 704 866-3195

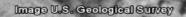


# Robert C. Clay – CCIM

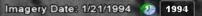


Development. Brokerage. Counsel.

# Adams Bluff Belmont, NC



@2010 Google 35°14'38.65" N 81°01'22.48" W elev 637 ft




🚯 લ ભ્

1/21/1994 1993

XX

1110 ►I 2010



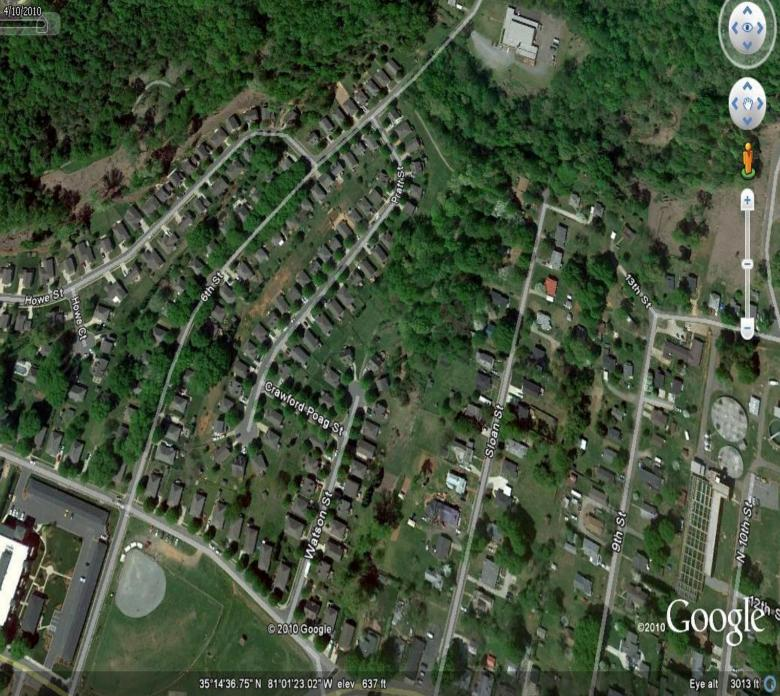
Google

63

~

(0)

3



0

Imagery Date: 4/10/2010 🕗 1994

Catawbaist

4th St

Church St









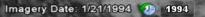


# Hawthorne Belmont, NC



N

Image U.S. Geological Survey




1/21/1994

© 2010 Google 35°14'15.71" N 81°02'04.36" W elev 688 (t



124.17

Eye alt 2886 ft













### McAdenville, NC

McAdenville

N. HEI THE

© 2010 Google

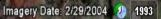
TUTUT

GOOGLE"

(ês)

35°15'22.35" N 81°04'33.62" W elev 608 (t





3/30/2004

Eye alt 2649 ft 🔘

BEDIO GOOgle"

Ň

(0)

Church St

LakeviewDr

10

© 2010 Google

Academ

Eye alt 2949 (t 🔘


©2010 Google

0

(ô)

(ê)


+



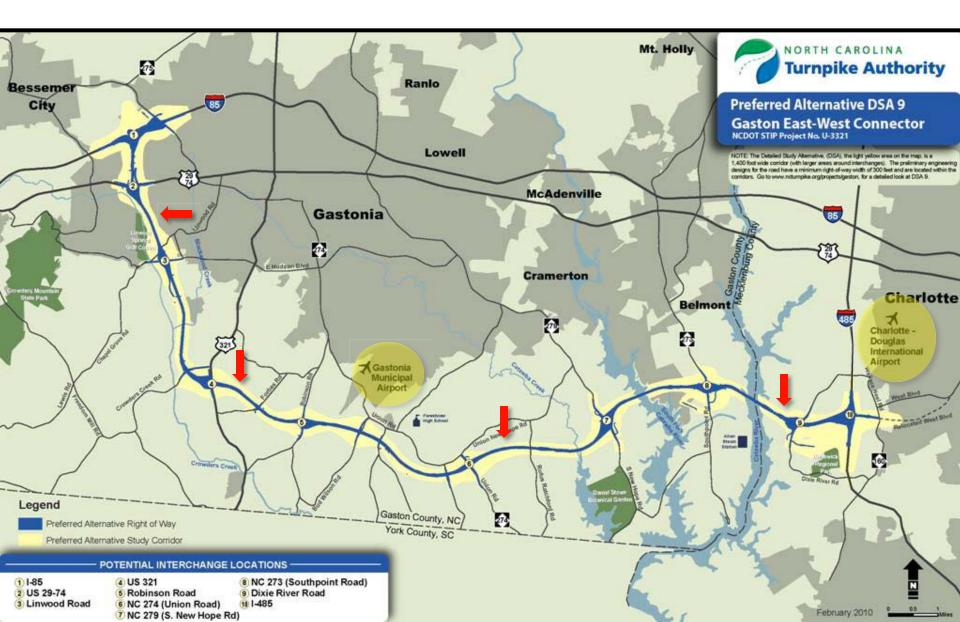








### **Garden Parkway**

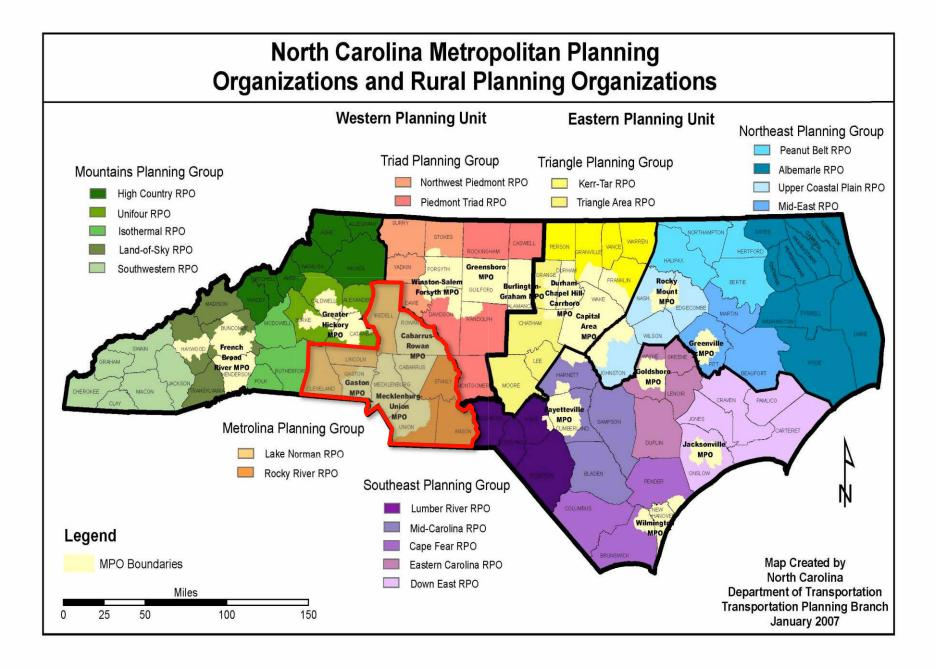


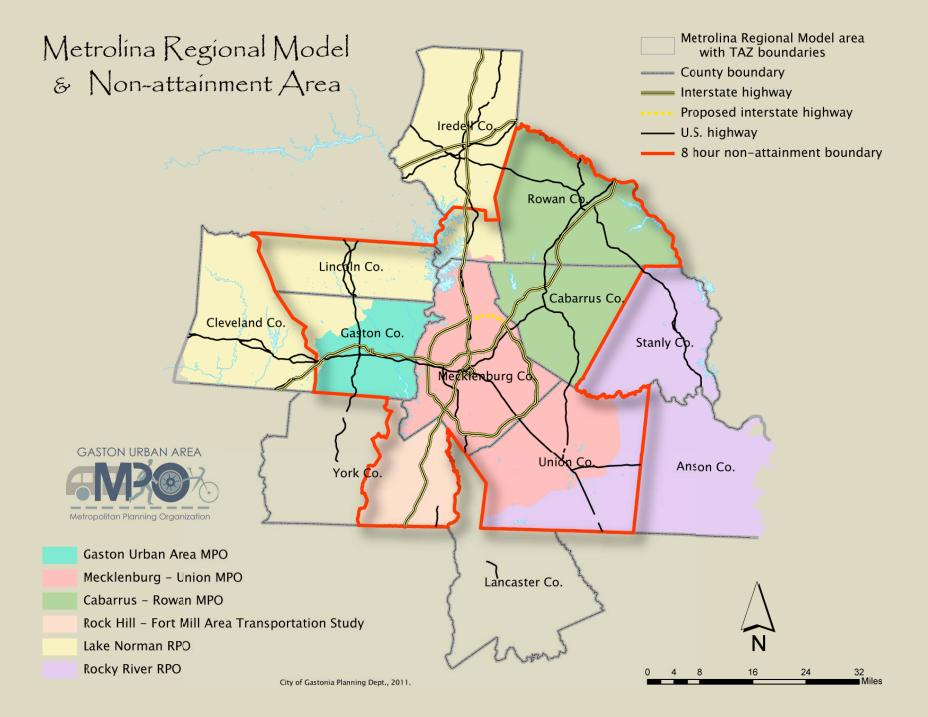
Robert C. Clay – CCIM Clay Realty Advisors 704 824-3311



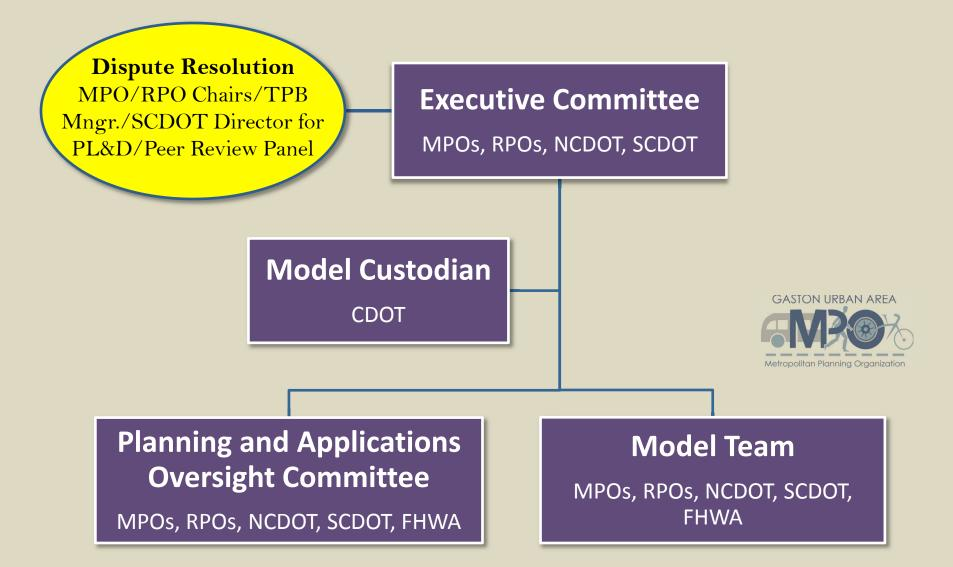
# James Henry Graham, Jr. – AICP City of Gastonia

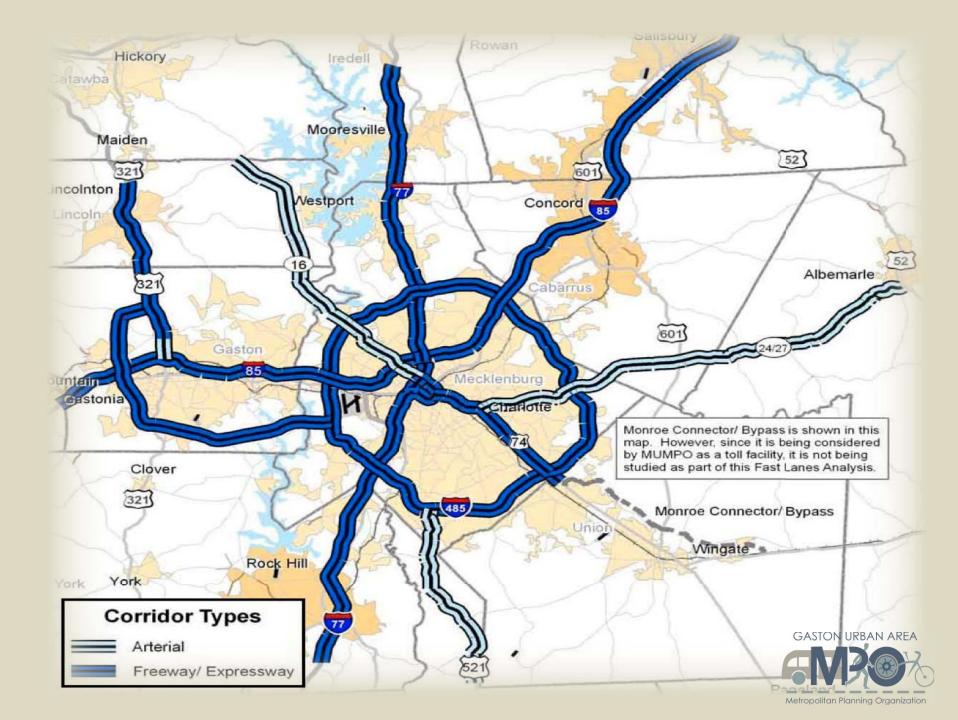


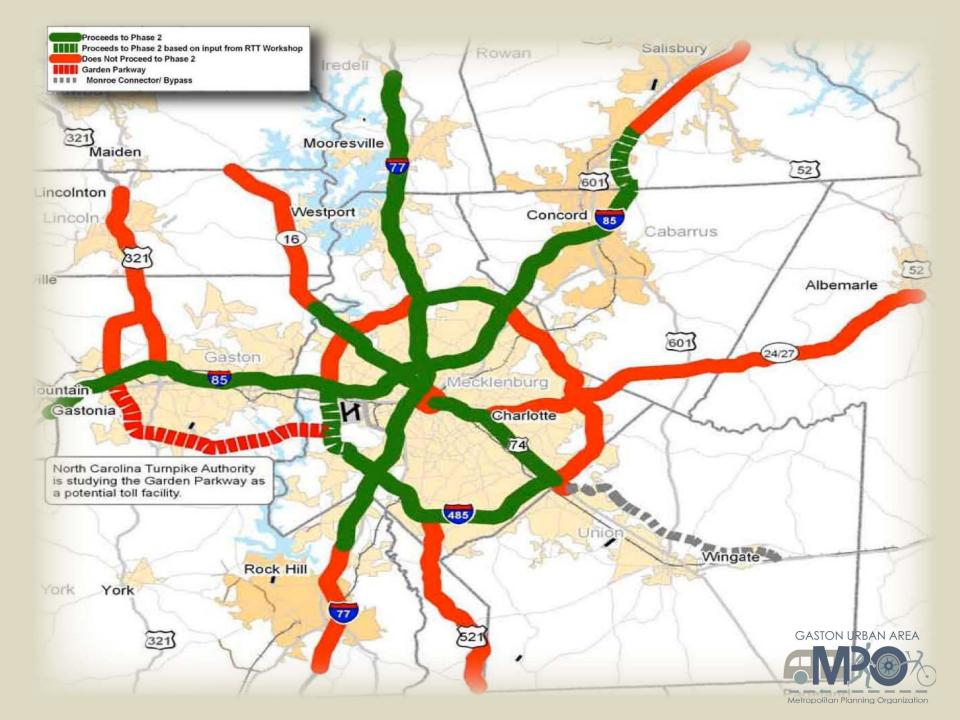




### **Metrolina Regional Model MOA Governance Structure**







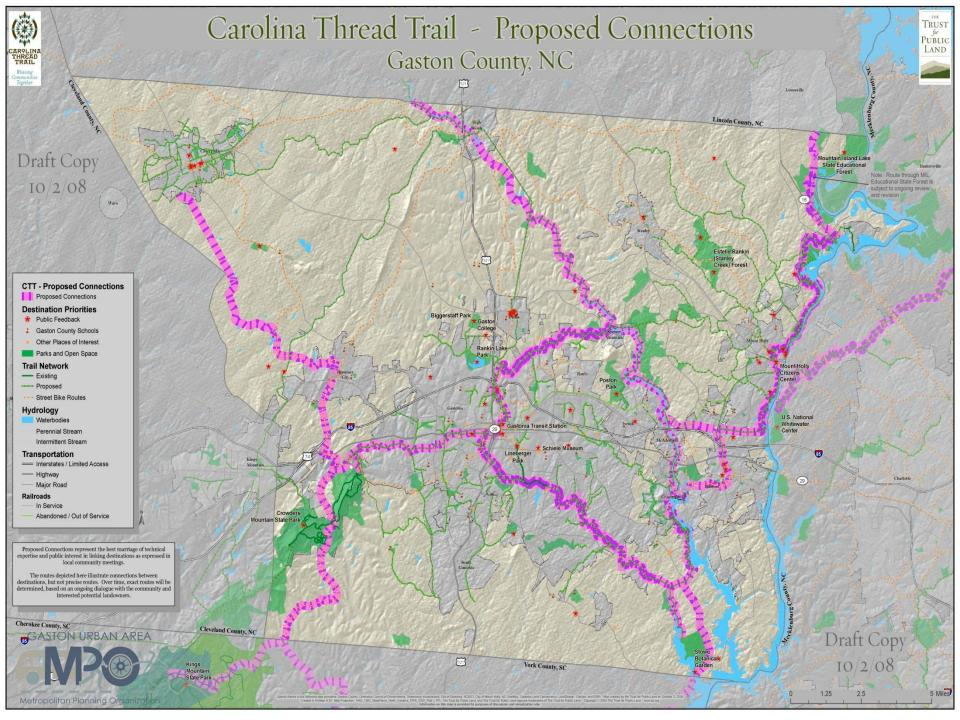


The Carolina Thread Trail is a regional network of greenways and trails that will reach 15 counties and 2.3 million citizens.

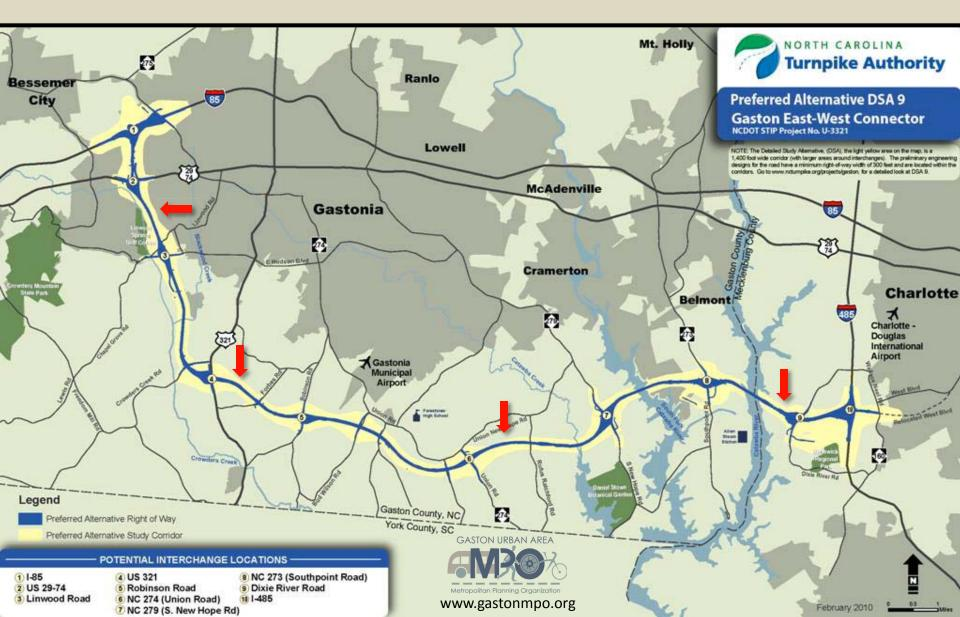
It will link people, places, cities, towns and attractions. It will link lives.

The Thread will emerge over time as communities work together to plan and build trails reflecting community character, aspirations and priorities.






#### **Gaston East-West Connector**















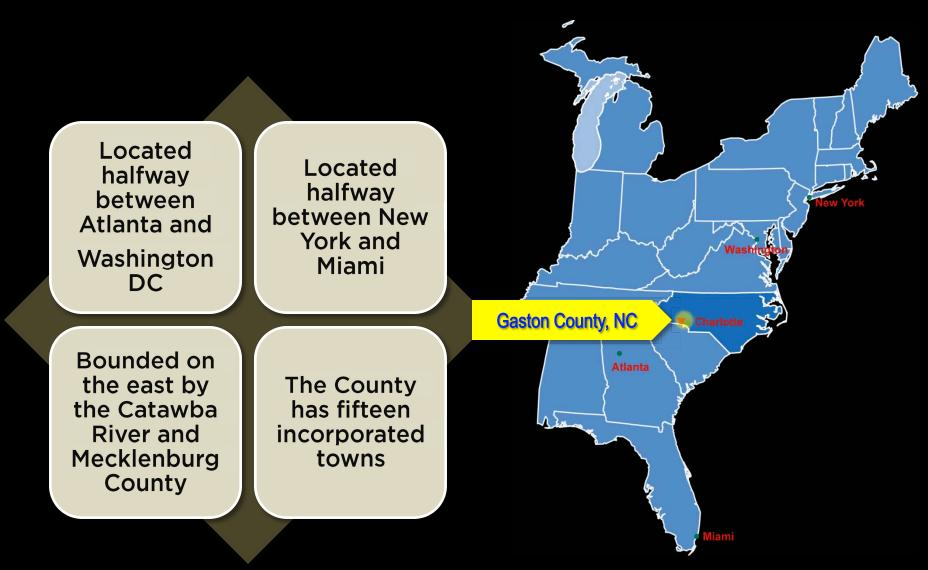
#### James Henry Graham, Jr. - AICP Gaston MPO Principal Transportation Planner 704 854-6663 hankg@cityofgastonia.com



# David L. Williams - AICP Gaston County Government



## **GASTON COUNTY - NORTH CAROLINA**





## DEMOGRAPHICS

	Population Distribution (Year 2010)			
	North Carolina	Gaston County	Gastonia	Percentage
Total Population	9,552,054	210,477	75,771	
One Race	9,380,117	207,714	74,612	99%
White	6,638,678	168,171	50,952	80%
Black/African American	2,044,140	31,782	19,868	15%
American Indian/Alaska				
Native	114,625	631	156	0%
Asian or Pacific Islander	191,041	2,525	1,028	1%
Some other race	382,082	4,450	2,537	2%
Two or More Races	171,937	2,763	1,159	1%
Hispanic/Latino (Any Race)	792,820	13,470	7,856	6%

Source: Source: U.S. Bureau of the Census, 2000 Census of Population and Housing, ESRI forecasts for 2010 and 2015 were effective as of July 1, 2009.



## DEMOGRAPHICS

### 2009 Gaston County Pop: 207,234

Belmont Bessemer City Cherryville Cramerton Dallas	10,461 5,637 5,795 3,504 4,033	Kings Mountain (Part) Lowell McAdenville Mount Holly Ranlo	1,063 2,779 606 11,787 3,369
	,		-
Gastonia	75,280	Spencer Mountain	53
High Shoals	812	Stanley	3,272

### 2009 County Balance Pop.: 78,783 Estimated 2010 County Pop.: 212,000

With 15 Municipalities, Gaston County ranks #2 in the State after Brunskwick County with 19.



### **ELECTED OFFICIALS SEMINAR**

- Elected Officials Seminar was created in 1979.
- County and Municipal Elected Officials meet to discuss issues concerning their communities, including Land Use.
- EOS meets quarterly in different locations.

## Gaston County Comprehensive Planning Program

STANLEY

SPENCER MTN.

LOWEL

Spencer

Gastonia

Aunicipal Airport

Gaston County, North Carolina

Enhancing the past while creating our future by planning wisely, funding responsibly, building thoughtfully, and growing together.

## **COMPRENHENSIVE PLAN**

- Natural Features
- $\circ$  Land Cover
- Land Use and Urban Form
- Population and Housing
- Commerce and Industry
- Transportation
- $\circ$  Public Services and Facilities
- Cultural Resources





### **Gaston County and Municipal Planners - GCaMP**

3 C'S

## **Communication Cooperation Coordination**

This is the main strategy the Board of Commission felt important for all the local governmental units to consider when working together pertaining to growth and land use matters especially at adjoining jurisdictional boundaries.



### **GCaMP Goals:**

- Serve as a support system
- Share practices
- > Share information on changes in their communities
- > Avenue for networking

### **GCaMP Results:**

- Members take information learned from a meeting and share it with their elected officials
- Shared information help officials to make more informed decisions



### **Gaston County and Municipal Planners - GCaMP**

#### **GCaMP** was created in November 2002



GCAMP encompasses 15 jurisdictions and includes their planners, Gaston County School Operations Director, Health Department representative and Law Enforcement representative.

- Meeting every other month since July of 2003.
- Each meeting is held in a different jurisdiction.
- Their meetings include a keynote speaker.
- Topics educate planners with a variety of issues.
- Typically between 12 and 17 people participate.





The purpose of the Unified Development Ordinance (UDO) is to raise the standards for development in Gaston County by working with the municipalities to draft an ordinance that promotes more quality, uniformity, and consistency in development standards.



The UDO combines and integrates all the land use ordinances for Gaston County into one document to include: Zoning, Subdivision, Manufactured Home Park, Watershed Water Supply, and Flood Damage Prevention.

It includes in the Appendix the Street Numbering and Road Naming Ordinance.



### CAN YOU GUESS WHAT THESE ARE?

BC-D, GR, GR/TN-D, H-C, IC-D, IC-D/BCD, INF-R, MH-R, NC-C, NC-R, NC-RCU, R-C, R-R, TN-D, B-1, B-2, B-3, EXI-3, GI-1, GI-2, MHO, PO, R-10, R-15, R-5, RA-15, RMF, B-1, B-2, B-3, GMC, R-12, R-15, R-25, R-9, RMF, RO, B-1, B-2, B3, I, O-I, R-1, R-2, R-3, R-4, B-1, B-2, B-3, B3-P, BC-1, I-2, OI-1, R-10, R-12, R-15, R-6, R-8, BG, BN, BR, IG, IP, OI, RA, RR, RSM, RV, RAM, RNBS, AP, B1, B1C, B2C, B-3PC, B-4C, C1, C1A, C-2, C-3, C-4, C-B, C-C, C-P, EI-1C, I-1C, I-2C, I-2LC, IG, IP, IU, MO & IC, O-I, O-1, O-1, O-2, O-M, R-1, R-2, R-3, R-4C, R-6C, R-6S(C), R-8C, RA, RMF, RMF-HC, B-1, B-2, M-1, R-15, R-20, R-7, R-A, C-1, C-2, C-3, I-1, I-2, R-10, R-20, R-5, R-6, R-6A, R-8, C-B, G-B, M-I, N-B, R-A, R-10, R-20, R-20A, B-1, B-2, L-I, O-I, R-10, R-12, R-20, R-8, R-8SF, R-A, B-1, B-4, EI-1, I-2, R-12, R-8, C-B, G-B, M-1, M-U, R-12, R-20, R-8





## REDUCES THE NUMBER COUNTY WIDE ZONING DISTRICTS LIST IN UDO

R-1, R-2, R-3, RLD, RS-20, RS-12, RS-8, R-MF, TMU, OLC, O-1, OM, CBD, UMU, GPX, NBS, C-1, C-2, C-3, I-1, I-2, I-3, I-U

## 23 TOTAL GENERAL ZONING DISTRICTS



### **Unified Development Ordinance - UDO**

#### **Board of County Commission**

Mickey Price, Chair Pearl Burris Floyd, Vice Chair Tom Keigher Jack Brown Joe Carpenter John Torbett Allen Fraley

Martha Jordan, Clerk to Commission

#### **County Management**

Jan Winters County Manager Phil Ponder, Assistant County Manager Charles Moore, County Attorney Samuel C. Shames, Assistant County Attorney

#### **County Planning Board**

L. E. Alford, Chair Jerry Campbell, Vice Chair Frank Ellington Phil Coyle Bill Craig C.E. "Spike" Stevens Betty Walker Larry Hurlocker Rev. Frank Milton Kenneth Lutz

#### **Steering Committee**

Jerry Campbell **Jim Stewart Bob Clav** Jerry Fleeman Jack Kiser, City of Gastonia Michelle Nance, City of Gastonia Hank Graham, Gaston Urban Area MPO Greg Beal, City of Mount Holly Steve Baucom, Town of Cramerton Kevin Krouse, City of Bessemer City Richard Elam, City of Cherryville Chuck Webb, Town of Ranlo Ben Blackburn, Town of Lowell David Kahler, Town of Dallas Barry Webb, City of Belmont Elson Baldwin, City of Belmont Robert Greback, Town of Stanley Beth Usery, Town of High Shoals Sheila Shepherd, Town of McAdenville Kris Spivey, Gaston County Schools Willie King, Jr., Gaston County Ronald Smith, Gaston County David Williams, Gaston County Danny Garrett, Gaston County Larry Hurlocker, Gaston County

#### Gaston County Planning and Development Services Staff

David L. Williams, Director Willie King, Jr. Senior Planner Ronald Smith, Land Use Administrator Laura Hamilton, Land Use Officer Patrick Armstrong, Senior Environmental Planner Jena Koone, Planning GIS Manager Sarah Carpenter, Planning GIS Specialist Juan Garcia, Planning GIS Data Analyst William Dean, Land Use Officer Tony Dye, Land Use Officer

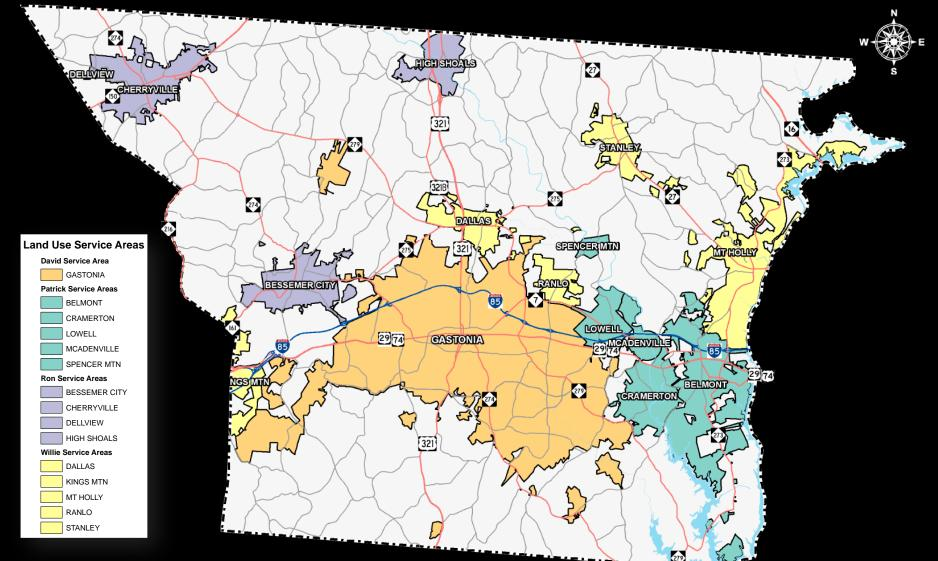
Technical Assistance provided by:



Centralina Council of Governments



### **Gaston Land Use Extension - GLUE**





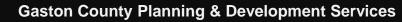
## **Gaston Land Use Extension - GLUE**

- Gaston Land Use Extension was created in the County Planning Office between 2007 and 2008.
- This effort is a line of communication between the County Planning Office and all Municipal Planning Offices.
- The idea behind GLUE stems from the Gaston County and Municipal Planners (GCaMP) Group.



## **Gaston County - North Carolina**







### David Williams, AICP Gaston County Planning Director 704 866-3195 david.williams@co.gaston.nc.us



### 10<sup>th</sup> Annual New Partners for Smart Growth Successful Multi-jurisdictional Planning Partnerships

February 3-5, 2011 Charlotte, North Carolina